Collaborative Trailheads

Maintaining SGID Data in OpenStreetMap

Erik Neemann | Greg Bunce





UGRC does not imply endorsement by, or affiliation with, the OpenStreetMap Foundation







UTAH AGRC
Automated Geographic Reference Center







Looking South from 500 N

2022







SGID (background)



...the State Geographic Information Datasource (SGID)

1970s

Discussions about statewide geographic data

1980s

- State signed a contract with ESRI
- State GIS office was established

1990s

 State Geographic Information Datasource (SGID) was established via legislation





"Encourage and facilitate the effective use of geospatial information and technology for Utah"

Authoritative SGID Datasets

... Utah's Framework data

- **Authoritative datasets** are framework layers that can be used as building blocks to derive other datasets or drive applications and critical business systems
 - Sourced from well-defined data stewards
 - A relative few, high-impact datasets are a focus for recurring updates

Utah's Framework layers (not an inclusive list)

- **Address Points**
- **Road Centerlines**
- **PSAP** Boundaries
- County/Municipal Boundaries
- **Assessor Parcels**
- **Voting Precincts**
- **Political Districts**
- Land Ownership
- **School Districts**
- Tax Areas

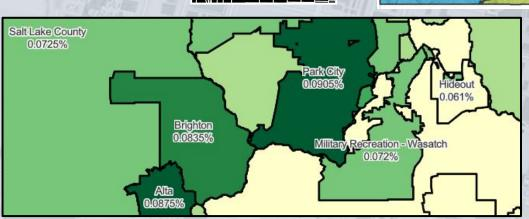


District 3

District 1

District





Other SGID Datasets

...a couple hundred more layers

- Many other datasets get less attention because:
 - o not as "high-impact"
 - no well-defined data steward
- These datasets get updated less frequently or even left behind
- Often these fall into our 'Recreation' and 'Society' data categories

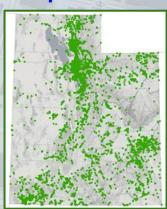




"How can we improve these datasets? What other avenues are there for data updates?"

OpenStreetMap (OSM)

- Leverage the community of open source mappers to benefit everyone
- Previous success in building from OSM data:
 - Utah Open Source Places
 - 26K+ features, rebuilt every two weeks from OSM data
 - Carries the same <u>ODbL 1.0 license</u> as OSM



Trailheads Project

...a collaborative venture

Low-risk datasets under initial consideration as a pilot in OSM:

- Golf Courses
- Fire Stations
- Libraries
- o Trails
- Ski Lifts
- o Trailheads!



zionnationalpark.net



KIIT\

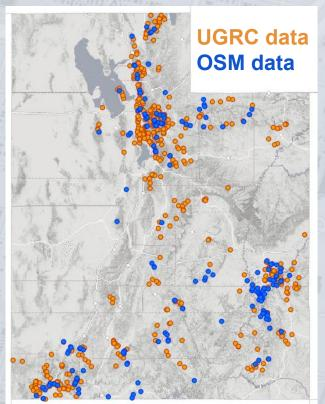
- Outreach for OSM perspective
 - Martijn van Exel local OSM guru
 - OSM Trails Working Group
- Created UGRC Collaborative Trailheads GitHub Repo
- Reviewed existing OSM trailhead guidance
- Determined "best practices" for adding trailheads



© 2023 HxGN Content Program, Hexagon

Trailheads Project

...data comparison





Initial datasets:

- 568 UGRC trailheads
- 222 OSM trailheads in Utah
 - 188 were "named"
- Combined datasets by excluding UGRC points within 200m of OSM points (64)
 - Final count of 725 trailheads
- Data review needed...more in a moment
 - Is there a name? Is the name correct?
 - o Is the location correct?
 - What other info can be provided?



...OpenStreetMap

- 1) Create an OSM account
- 2) Log in and make edits

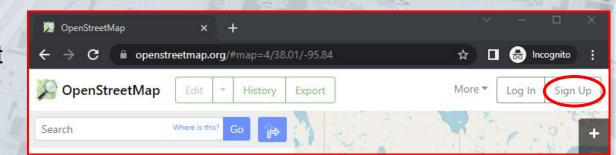
Data Editors

- Web-based iD editor
- Desktop and Mobile (Android and iOS)
 - o JOSM, Vespucci, GoMap!!

OSM Community

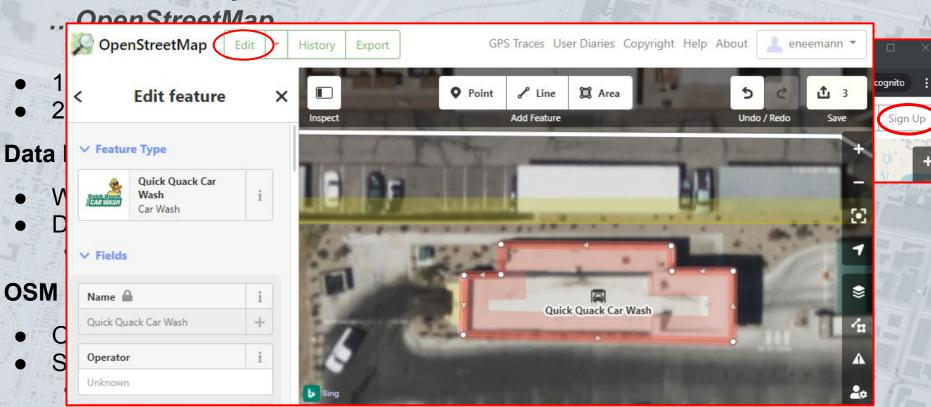
- OSM Calendar shows upcoming events: https://osmcal.org/?in=United%20States
- Slack community: https://slack.openstreetmap.us/
 - Specifically, the #local-utah channel



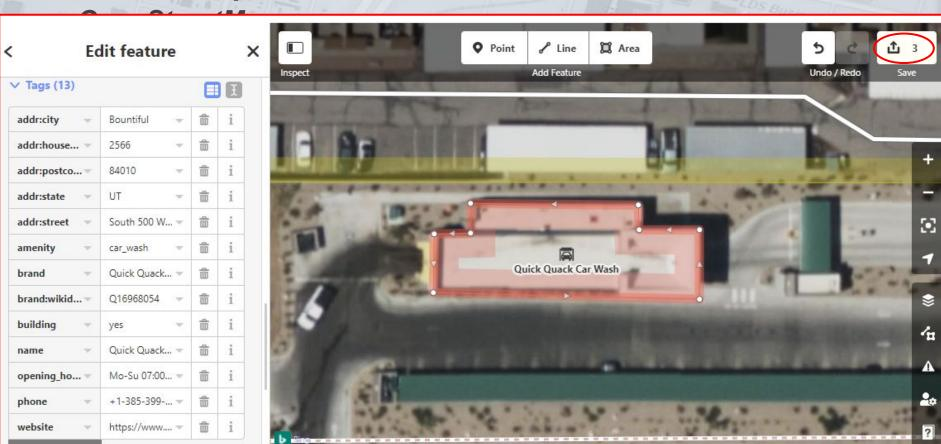


UGRC Blog Post: https://gis.utah.gov/collaborative-trailheads/









...OpenStreetMap

- 1) Create an OSM account
- 2) Log in and make edits

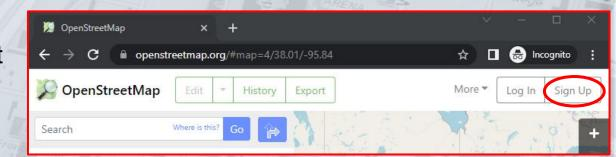
Data Editors

- Web-based iD editor
- Desktop and Mobile (Android and iOS)
 - o JOSM, Vespucci, GoMap!!

OSM Community

- OSM Calendar shows upcoming events: https://osmcal.org/?in=United%20States
- Slack community: https://slack.openstreetmap.us/
 - Specifically, the #local-utah channel





UGRC Blog Post: https://gis.utah.gov/collaborative-trailheads/

How to Help with Trailheads?

... MapRoulette



- Tool that serves random micro-tasks for OSM data improvements
- Challenges are created by users with specific tasks
- Other users can participate and improve the data
- Find the <u>'Improve Trailheads in Utah'</u> challenge!
 - https://maproulette.org/challenge/28673
 - Review/update existing OSM trailheads or create new ones from the UGRC data

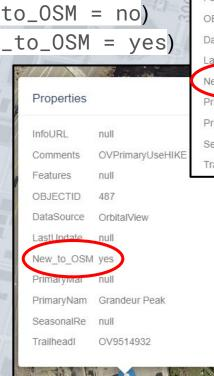




How to Help with Trailheads?

... MapRoulette

- Two Primary types of tasks:
 - 1) Review/update existing OSM trailheads (New_to_OSM = no)
 - 2) Add UGRC trailheads missing from OSM (New_to_OSM = yes)
- Required OSM Tags
 - highway = trailhead
 - name = Grandeur Peak (strongly recommended)
- UGRC Recommended OSM Tags
 - operator = Salt Lake City
 - o <u>drinking water</u> = yes / no
 - bin = yes / no (waste basket)
 - o <u>toilets</u> = no / yes
 - website = url_with_official_info.org
 - o <u>fee</u> = no / yes / conditional
 - o <u>access</u> = yes / no / private / permit / customers



Properties InfoURL Features **OBJECTID** New to OSM no Benchmark Trailhead SeasonalRe Trailheadl



How to Holp with Trailhoads?



MapRoulette

Dashboard

Find Challenges

Leaderboard

Learn







Improve Trailheads in Utah 🔒 …

Utah Improvements



This challenge has locations for existing OSM trailheads (highway=trailhead) and locations sourced from the Utah Geospatial Resource Center's (UGRC) trailheads data set. The existing data should be reviewed for accuracy/improvements or new data should be added, where applicable.

There are two types of locations to be reviewed in this challanga

COMPLETION

Add MR Tags

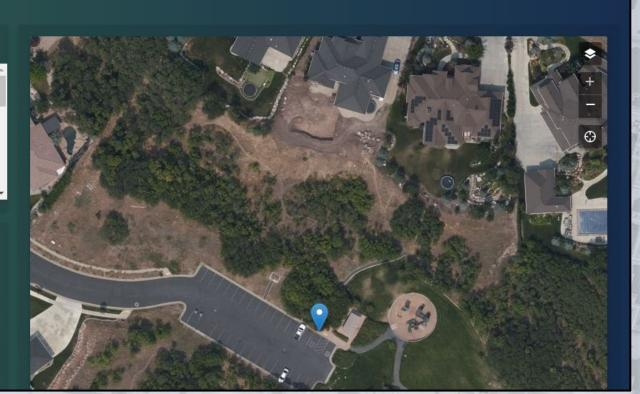
Current Editor: Edit in iD (web editor) >

Edit

Not an Issue

Skip

Other...

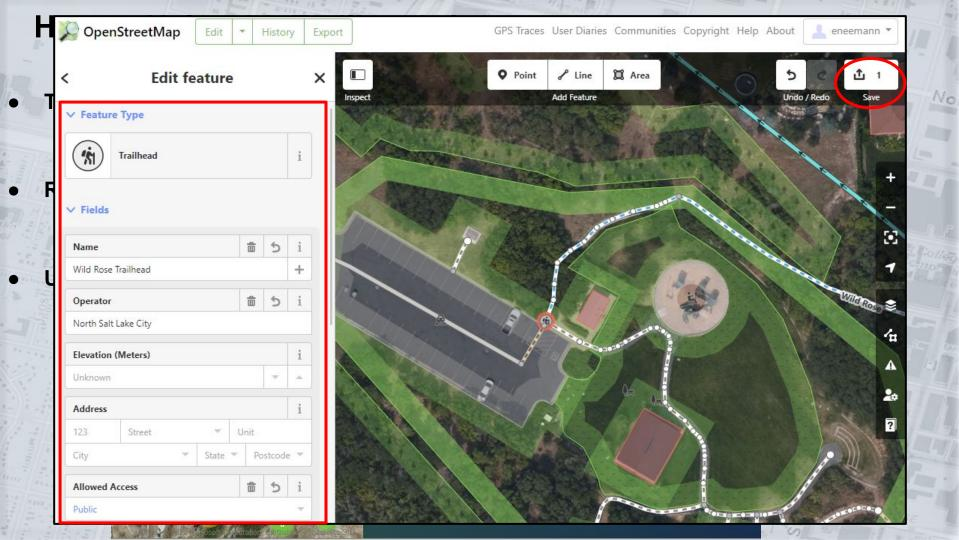








eneemann V



How to Help with Trailheads?
Improve Trailheads in Utah 6 ...

Utah Improvements

INSTRUCTIONS

This challenge has locations for existing OSM trailheads (highway=trailhead) and locations sourced from the Utah Geospatial Resource Center's (UGRC) trailheads data set. The existing data should be reviewed for accuracy/improvements or new data should be added, where applicable.

There are two types of locations to be reviewed in thic challanna

COMPLETION

Add MR Tags

I fixed it!

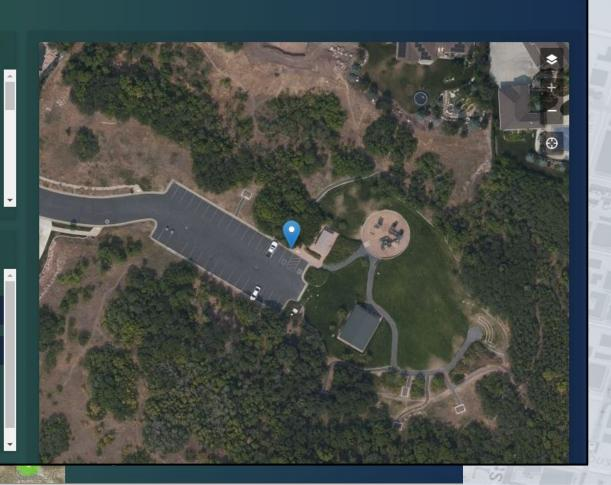
Too hard / Can't see

Already fixed

Not an Issue

Other...

Cancel Editing



How to Help with Trailheads? Improve Trailheads in Utah 6 ...

Utah Improvements

INSTRUCTIONS

This challenge has locations for existing OSM trailheads (highway=trailhead) and locations sourced from the Utah Geospatial Resource Center's (UGRC) trailheads data set. The existing data should be reviewed for accuracy/improvements or new data should be added, where applicable.

There are two types of locations to be reviewed in thic challanna

COMPLETION

Add MR Tags

I fixed it!

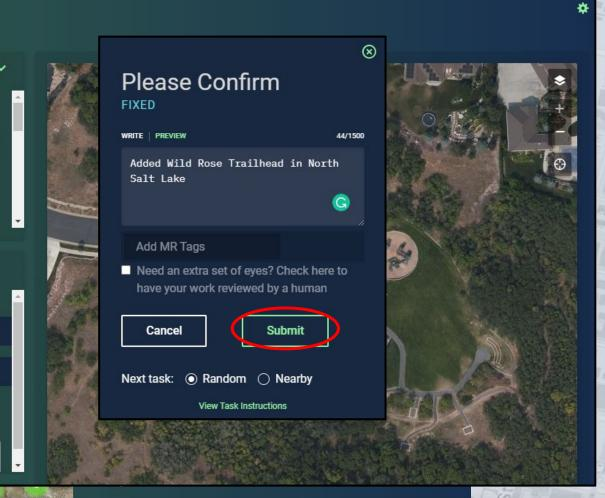
Too hard / Can't see

Already fixed

Not an Issue

Other...

Cancel Editing



Takeaway(s)

UGRC Utah Geospatial Resource Center

...the crowdsourcing advantage

- UGRC doesn't have staffing to constantly update every layer
- There may be better ways to maintain certain datasets...OpenStreetMap
- Benefits of maintaining non-authoritative SGID data in OpenStreetMap:
 - More/better data in OpenStreetMap
 - UGRC/citizens gets more updates to statewide datasets
 - Community involvement and teamwork
 - Full transparency and data history
- Trailheads are our first pilot project
- You can participate!





Questions?



Greg Bunce

email: gbunce@utah.gov

twitter: obunce greg

Erik Neemann

email: eneemann@utah.gov

twitter: @Erik UGRC